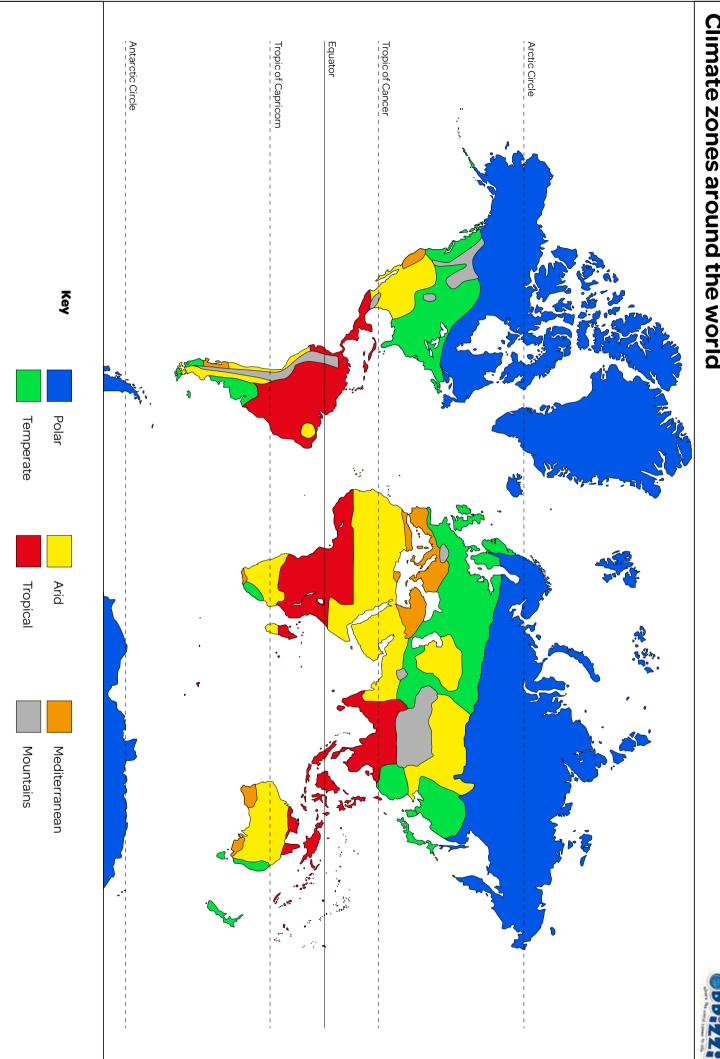
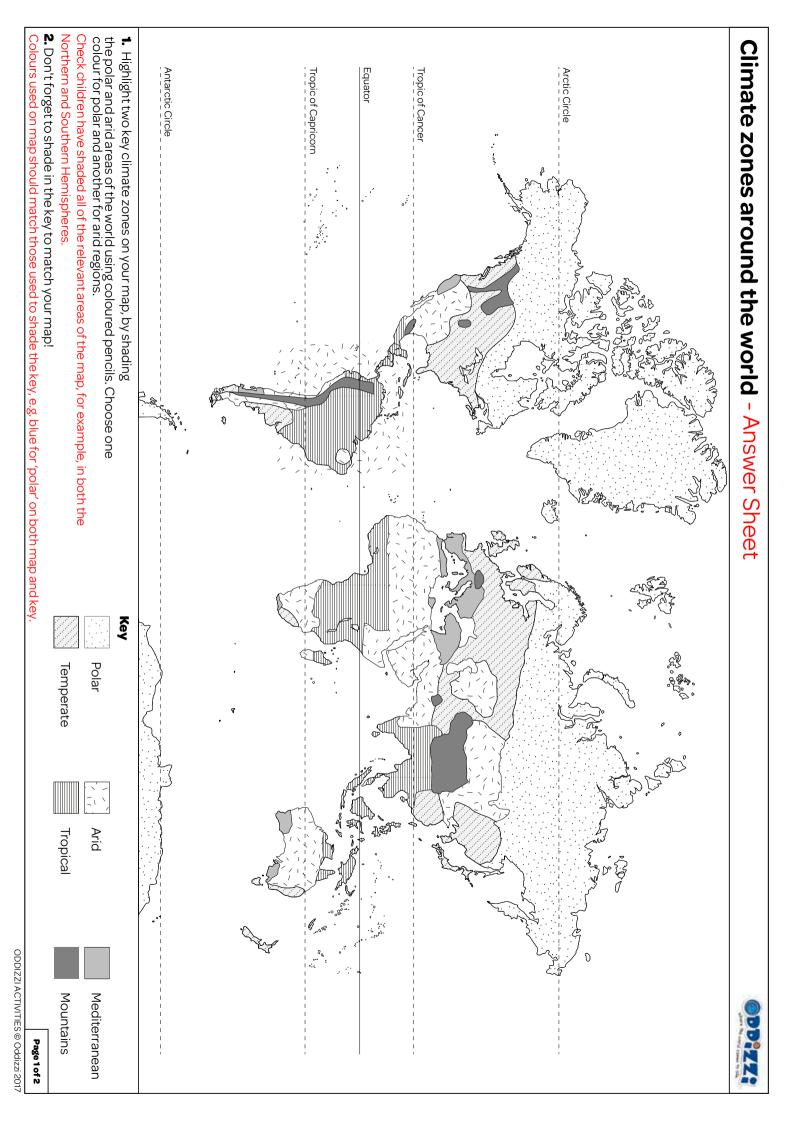


Hints: Describe the temperature AND the pattern of rainfall/snowfall or anything else wet!	b. Write a definition of an arid climate.	4a. Write your own definition of a polar climate.	THEN log onto www.oddizzi.com to find out more about polar and arid climates.	Hints: Include key world features like: Northern Hemisphere, Southern Hemisphere, Equator, Tropic of Cancer, Tropic of Capricorn, Arctic Circle and Antarctic Circle. Your rules about where different climate regions are found might also include the names of the different continents.		b. Write a rule (or two) about where the world's arid regions are found.	You could start: 'As a rule, the world's polar regions are found'	Chryster and a contract the contract the world continued
	Hints: Describe the temperature AND the pattern of rainfall/snowfall or anything else wet!	b. Write a definition of an arid climate.	4a. Write your own definition of a polar climate. b. Write a definition of an arid climate.	THEN log onto www.oddizzi.com to find out more about polar and arid climates. 4a. Write your own definition of a polar climate. b. Write a definition of an arid climate. Image: Describe the temperature AND the pattern of rainfall/snowfall or anything else wet!	Hints: Include key world features like: Northern Hemisphere, Southern Hemisphere, Equator, Tropic of Cancer, Tropic of Capricorn, Actic Circle and Antarctic Circle. Your rules about where different climate regions are found might also include the names of the different continents. THEN log onto www.oddizzi.com to find out more about polar and arid climates. 4a. Write your own definition of a polar climate. b. Write a definition of an arid climate. b. Write a definition of an arid climate.	Hints: Include key world features like: Northern Hemisphere, Southern Hemisphere, Equator, Tropic of Cancer, Tropic of Capricorn, Arctic Circle and Antarctic Circle, Your rules about where different climate regions are found might also include the names of the different continents. THEN log onto www.oddizzi.com to find out more about polar and arid climates. 4a. Write your own definition of a polar climate. b. Write a definition of an arid climate. b. Write a definition of an arid climate.	b. Write a rule (or two) about where the world's arid regions are found. Hints: Include key world features like: Northern Hemisphere, Southern Hemisphere, Equator, Tropic of Capricorn, Arctic Circle and Antarctic Circle. Your rules about where different climate regions are found might also include the names of the different continents. THEN log onto www.oddizzi.com to find out more about polar and arid climates. 4a. Write your own definition of a polar climate. b. Write a definition of a polar climate. b. Write a definition of an arid climate. b. Write a definition of an arid climate.	it of the diffe









	Hints: Describe the temperature AND the pattern of rainfall/snowfall or anything else wet!
temperature is as high as 30°C (100°F), but can exceed 53°C recipitation a year.	For example in Khartoum, on the southern edge of the Sahara Desert, the average temperature is as high as 30°C (100°F), but can exceed 53°C (127°F). On average, Khartoum receives a total of just 120mm (about 5 inches) of precipitation a year.
nches) of precipitation a year, it is called a desert.	A place with an arid climate is very hot and dry. If it receives less than 250mm (7.8 in
f named places and temperature and precipitation facts):	b. Write a definition of an arid climate. Expect some or all of the following (credit use of
7°C (44°F) and the average temperature in January is -8°C (17.6°)stly snow!	For example, in Nuuk, the capital of Greenland, the average temperature in July is 7°C (44°F) and the average temperature in January is -8°C (17.6° F). Nuuk receives about 700mm (27 inches) of precipitation every year, but it's mostly snow!
s and cool, short summers.	A place with a polar climate will experience extremely cold, long and snowy winters
Expect some or all of the following (credit use of named places and temperature and precipitation facts):	4a. Write your own definition of a polar climate. Expect some or all of the following (cre-
different continents.	Your rules about where different climate regions are found might also include the names of the different continents. THEN log onto www.oddizzi.com to find out more about polar and arid climates.
or, Tropic of Cancer, Tropic of Capricorn, Arctic Circle and Antarctic Circle.	Hints: Include key world features like the: Northern Hemisphere, Southern Hemisphere, Equator, Tropic of Cancer, Tropic of Capricorn, Arctic Circle and Antarctic Circle
Id desert, therefore you may want to reinforce the fact that on the	far from the poles. [Note: some children will be aware that Antarctica is arid, a cold desert, therefore you may want to reinforce the fact that on the climate zones map 'Arid' means 'a hot desert or semi-desert'.
	close to either the Tropic of Cancer or the Tropic of Capricorn.
in both the Northern and the Southern Hemispheres.	 b. Write a rule (or two) about where the world's arid regions are found. The world's arid regions are found both north and south of the Equator.
r from the Equator	close to the Poles on or close to the Arctic or Antarctic Circle far
	3a. Can you suggest a rule (or two) to describe where the world's polar regions are found? You could start: 'As a rule, the world's polar regions are found'
	Climate zones around the world continued Answer Sheet
	mate ronde around the world sections - Answer Shee

ODDIZZI ACTIVITIES © Oddizzi 2017

Characteristics of Different Climate Zones



Identify each climate zone using the description and photograph.

Climate Zone	Description	Photograph
	Very dry: less than 250mm of rain in desert regions Temperatures peak in summer months at 40°C or more! Temperatures can drop 20°C between midday and midnight	
	High temperatures all year round Wet, wet, wet! Rainfall totals 2000mm a year Two seasons: wet and dry (or drier!)	
	Four seasons No extremes of temperature – it's tepid Year-round rainfall: summer may be the wettest season	
	Short winter days, and the midnight sun in summer Sub-zero temperatures for seven months of the year No wetter than the temperate zone, maybe drier	
	Intense sunshine ripens citrus fruits here Take a siesta in summer months to cope with the heat Plentiful winter rain makes up for very dry summer months	

FACT-FILE Climate Zones



What's the difference between weather and climate?

Climate is 'average weather'. Scientists calculate climate using information about temperature and precipitation (rain, sleet and snow) collected over thirty years or more. This information is collected at **weather stations**.

Around the world there are different **climate zones**. The different weather in each zone affects the people, plants and animals that live there. **Tropical**, **arid**, **Mediterranean**, **temperate** and **polar** are all names of different types of climate that occur in certain zones. But why does the weather vary depending on where you live?

Is latitude important?

The **Equator** is an invisible line that divides the world into two halves, or hemispheres. Latitude is the distance you live from the Equator. Latitude is measured in degrees – and you're either north or south of this imaginary line.

Your location on the Earth's surface affects the amount of the sun's energy you receive across the year. In turn, this shapes the climate. The city of London has a latitude of about 51° north. The city of Manaus in Brazil has a latitude of 3° south, meaning that it's much closer to the Equator than London. Manaus is a lot warmer than London all year round, because the sun's energy is more concentrated the closer you live to the Equator. This is because the Earth is a sphere.

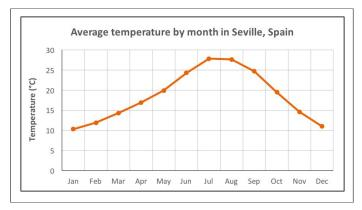
The differences between the temperatures in different places around the world affect the pattern of rainfall or **precipitation**.

Did you know?

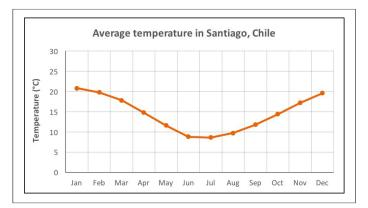
Apart from the Equator, there are other important lines of latitude, called the Arctic and Antarctic Circles and the Tropics of Cancer and Capricorn.

The Northern and Southern Hemispheres

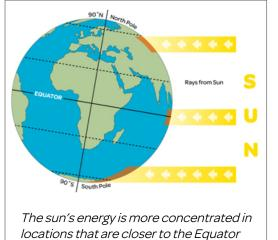
Places in the **Northern** and **Southern Hemispheres** can have a similar climate. For example, there are places in both hemispheres with a Mediterranean climate. But there's one major difference between the climate of Seville, in Spain, and Santiago, in Chile: the timing of the seasons is reversed. In June, when it's summer in Seville, it's winter in Santiago.



Graph of temperature by month in Seville

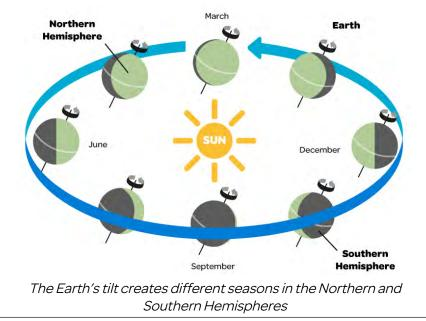


Graph of temperature by month in Santiago




The Earth's tilt

You'll remember that the Earth travels around the sun. A full **orbit** takes a year. And as the Earth travels, it spins on its **axis**. But did you know that the Earth spins on an axis that is tilted? It is this **tilt** that means that the Northern and Southern Hemispheres experience seasons at different times of the year.



Is our climate changing?

Climate zones around the world can be mapped – and because people have been watching the weather for a long time, we can predict what it will be like where you live. But people's activities are creating some changes. Climate-changing greenhouse gases are causing warmer temperatures and less predictable weather. Temperatures recorded in 2016 are likely to be the highest seen yet (even higher than the temperatures in 2015).



FACT-FILE Climate Zones

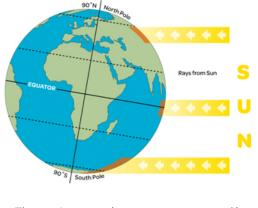


What's the difference between weather and climate?

Climate is 'average weather'. **Meteorologists** (scientists who study weather) work out what the average is by using information about temperature and precipitation (rain, sleet and snow) collected over thirty years or more. This information is collected by people using scientific instruments at weather stations.

Around the world there are different **climate zones**, where particular weather affects people, plants and animals. **Tropical**, **arid**, **Mediterranean**, **temperate** and **polar** are all names of different types of climate that occur in certain zones. From the sub-zero climate at the poles,

to warm and wet weather in the tropics, we'll take you through the what, where, when and why of climate.



The sun's energy is more concentrated in locations that are closer to the Equator

Is latitude important?

The **Equator** is an invisible line that divides the world into two halves, or **hemispheres**. **Latitude** is the distance you live from the Equator. Latitude is measured in degrees – and you're either north or south of this imaginary line that wraps around the globe.

Your location on the Earth's surface affects the amount of the sun's energy you receive across the year. In turn, this shapes the climate where you live. For example, the city of London has a latitude of about 51° north, whereas the city of Manaus in Brazil has a latitude of 3° south – Manaus is much closer to the Equator than London. Manaus is a lot warmer than London all year round, because the sun's energy is more concentrated the closer you live to the Equator. This is because of the Earth's spherical shape.

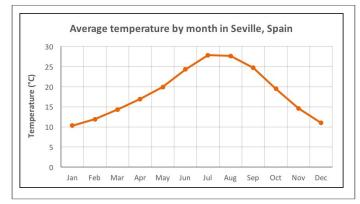
The differences in temperature in different places around the world affect the pattern of rainfall or **precipitation**. Meteorologists are interested in temperature and precipitation: they study how hot or cold it is in a place and how wet.

Did you know?

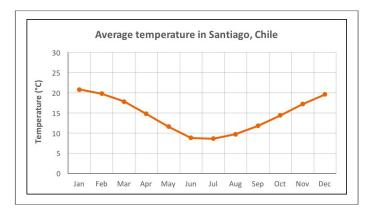
Apart from the Equator, there are other important lines of latitude, called the Arctic and Antarctic Circles and the Tropics of Cancer and Capricorn.

The Northern and Southern Hemispheres

Places in the **Northern** and **Southern Hemispheres** can have a similar climate. For example, there are places in both hemispheres with a Mediterranean climate: Spain's capital, Seville, is in the Northern Hemisphere, while the capital of Chile, Santiago, is in the Southern Hemisphere. They have the same kind of climate, but with one major difference: the timing of the seasons is reversed. What does this mean? In June, when it's summer in Seville, it's winter in Santiago. Take a look at the shape of the graphs that show how temperature changes across the year in these two places.



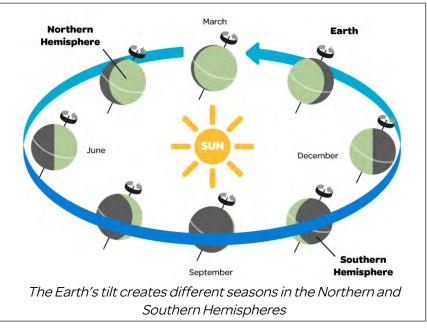
Graph of temperature by month in Seville



Graph of temperature by month in Santiago

The Earth's tilt

You'll remember that the Earth travels around the sun. A full **orbit** takes a year. And as the Earth travels, it spins on its **axis**. But did you know that the Earth spins on an axis that is tilted? It is this **tilt** that means that the Northern and Southern Hemispheres experience seasons at different times of the year.



Is our climate changing?

Because people have been watching the weather, and recording it, for a long time, we can predict what it will be like where you live next month or next year. Climate zones around the world can be mapped. But people's activities, like burning oil, coal and gas to make power, are creating some changes. Climate-changing 'greenhouse gases' released into our atmosphere are causing warmer temperatures and less predictable weather. Scientists around the world say that temperatures recorded in 2016 are likely to be the highest seen yet (they're still doing the number-crunching at the moment). They're expected to be even higher than temperatures in 2015 – previously, the warmest year on record.



Mediterranean

Key Words:

latitude

hemisphere

tilt

polar

\bigcirc	D	4	ZR
		-	

- 1. Draw yourself in the circle to become a detective!
- 2. Answer the questions below to complete your mission.

A. Tick 'true' or 'false' for the statements below.

Statements	True	False
1. Both the North and South Poles have a Mediterranean climate		
2. The Equator divides the Earth into two halves or hemispheres		
3. A zone is an area of land or sea		

B. Circle the correct answer.

- 4. Climate is...
 - a. Ancient weather
 - b. Average weather
 - c. Extreme weather
- 5. Latitude means how far north or south of the...
 - a. Equator you are
 - b. UK you are
 - c. tropics you are

- 6. A city in Brazil with a tropical climate is...
 - a. Madrid
 - b. Manaus
 - c. Montevideo

C. Draw three animals you might find in a region (or regions) with a polar climate.

D. What information do scientists need to be able to describe the climate?

	OBSERVER ODD'S MISSION:	Climate Zones	NAME:
	His mission	Odd needs your help! is to write a report on the facts p questions below in full sentence	presented in <i>Climate Zones.</i> es so that he can use the information in his
	n' is one word used to f these types of weath		ilar weather. (Hint: it's an 'umbrella term'.)
2. How long do	pes it take for the Eart	h to complete a full orbit of the s	sun?
	the following text mea the seasons is reverse		Northern and Southern Hemispheres:
4. How does lo	ocation on the Earth's	s surface affect climate?	
5. Describe th	nree differences betw	een the climate in Seville and Sa	ntiago.
GO ONLINE:		erranean climate? Visit: www.odo	ney similar and how do they differ, as a dizzi.com – Explore the World – Weather

	INSECTOR IZZI'S MISSION: Climate Zones	NAME:
	Inspector Izzi has a new job and needs a Her task is to write a detailed analysis of the Clim to help her read 'between the lines' and answer t	nate Zones Fact-file. She needs you
6. What sort of scie	entific instruments might be needed at a weath	her station?
-	a general rule to describe how average tempe North or South Pole?	ratures change as you travel from the Equator
8. Explain why the	seasons are different in the Northern and s	Southern Hemispheres.

9.	Why are people taking a	greater interest in our climate i	n the twenty-first century?
----	-------------------------	-----------------------------------	-----------------------------

EXTRA MISSIONS:

- 1. Find out about the climate where you live. What is the average temperature for this month? How do temperature readings taken from a thermometer in your school grounds compare with this average? Why might they be different?
- 2. Create a book cover for a new book entitled 'Climate Zones'. Include a title and images. On the back, put a summary of the big ideas you've read about in the text.

- 1. Draw yourself in the circle to become a detective!
- 2. Answer the questions below to complete your mission.

A. Tick 'true' or 'false' for the statements below.

Statements	True	False
1. Both the North and South Poles have a Mediterranean climate		1
2. The Equator divides the Earth into two halves or hemispheres	✓	
3. A zone is an area of land or sea	✓	

B. Circle the correct answer.

- 4. Climate is...
 - a. Ancient weather
 - b. Average weather
 - c. Extreme weather
- 5. Latitude means how far north or south of the...
 - a. Equator you are
 - b. UK you are
 - c. tropics you are

- 6. A city in Brazil with a tropical climate is...
 - a. Madrid
 - b. Manaus
 - c. Montevideo

C. Draw three animals you might find in a region (or regions) with a polar climate.

Answers will vary, but are likely to include: Arctic fox, Arctic hare, penguin (various), polar bear, skua, seal (various), whales (various).



D. What information do scientists need to be able to describe the climate?

Weather data, e.g. temperature and rainfall readings, taken over a long period of time, such as 30 years. (The timescale is key to the answer.)

OBSERVER ODD'S MISSION:

SSION: Climate Zones



Observer Odd needs your help!

His mission is to write a report on the facts presented in *Climate Zones*.

Answer the questions below in full sentences so that he can use the information in his report.

1. 'Precipitation' is one word used to describe different types of similar weather. (Hint: it's an 'umbrella term'.) Name three of these types of weather.

Rain or rainy weather, sleet and snow.

2. How long does it take for the Earth to complete a full orbit of the sun?

A year/365 days.

3. What does the following text mean in the paragraph entitled **The Northern and Southern Hemispheres**: 'The timing of the seasons is reversed.'

When it is summer in the Northern Hemisphere (in June, July, August, September), it is winter in the Southern Hemisphere and therefore much colder there (and vice versa).

4. How does location on the Earth's surface affect climate?

The sun's energy is more concentrated the closer you live to the Equator, because the Earth is spherical in shape/the Earth's surface is curved. More concentrated energy received at the Equator means higher temperatures - this also affects the pattern of rainfall.

(Children might also mention the tilt of the Earth's axis and how this affects the timing of the seasons. In addition, they may mention the way in which the temperature falls with greater altitude, although this is not outlined in the guided reading text.)

5. Describe three differences between the climate in Seville and Santiago.

Answers will vary, but may include facts such as:

- January is the hottest month in Santiago, whereas in Seville the hottest month is July.
- January is the coldest month in Seville, but in Santiago the coldest month is July.
- The temperature in Santiago is about twice that of Seville in January Santiago is about ten degrees warmer than Seville in January.

GO ONLINE:

Find out more about Seville and Santiago. How are they similiar and how do they differ, as a result of their Mediterranean climate? Visit: www.oddizzi.com – Explore the World – Weather and Climate – Climate

INSECTOR IZZI'S MISSION: Climate Zones



Inspector Izzi has a new job and needs a hand!

Her task is to write a detailed analysis of the Climate Zones Fact-file. She needs you

to help her read 'between the lines' and answer the questions below in full sentences.

6. What sort of scientific instruments might be needed at a weather station?

Answers will vary, but may include: thermometer (to measure temperature and humidity), rain gauge (for rainfall) or snow gauge, barometer (for pressure), weathercock or weather vane (for wind direction) and an anemometer (to measure wind speed).

7. Can you think of a general rule to describe how average temperatures change as you travel from the Equator towards either the North or South Pole?

As a general rule, the further north or south of the Equator you go, the cooler average temperatures are. (The exceptions to this are hot deserts, the taiga and the world's mountainous regions. For example, hot deserts, where the world's highest temperatures are recorded, are located some distance from the Equator. The taiga biome can be colder than the tundra biome, which lies further north in the Northern Hemisphere.)

8. Explain why the seasons are different in the Northern and Southern Hemispheres.

Because the Earth's axis is titled, the Northern Hemisphere (one half of the globe) is tipped or tilted *away* from the sun for part of the year. For example, in December, the energy the Northern Hemisphere receives is not as concentrated/is spread out over a larger area of land. As a result, temperatures are lower at this time. Meanwhile, in the Southern Hemisphere it is warmer, because this half of the Earth's surface is tilted towards the sun.

9. Why are people taking a greater interest in our climate in the twenty-first century?

In recent years, temperatures have been warmer than expected. Scientists around the world have shown this. People's activities are creating change/more climate-changing gases. Carbon dioxide/climate-changing greenhouse gases is/are causing warmer temperatures and less predictable weather.

People want to understand how they might be affected in the future.

EXTRA MISSIONS:

- 1. Find out about the climate where you live. What is the average temperature for this month? How do temperature readings taken from a thermometer in your school grounds compare with this average? Why might they be different?
- 2. Create a book cover for a new book entitled 'Climate Zones'. Include a title and images. On the back, put a summary of the big ideas you've read about in the text.